LAND-RISK: UN SISTEMA WEB-GIS A SUPPORTO DELLE DECISIONI PER IL MONITORAGGIO E LA VALUTAZIONE DEL RISCHIO FALDA PER UNA DISCARICA DI RIFIUTI

Ing. Stefano Bagli, PhD Ing. Paolo Mazzoli Ing. Valerio Luzzi Ing. Davide Broccoli







Torino, 14-15 Ottobre 2015

GECOsistema srl



GECOsistema is a specialist company providing advanced consulting/engineering and modeling services in the fields of water, energy, pollution and natural hazard management.

- Through advanced use of GIS and environmental models, we deliver both turnkey services and specialized consulting for:
 - 1) environmental impact studies and assessments
 - 2) water resources and natural hazards
 - 3) renewable energy assessment and development
 - 4) spatial decision support systems for optimal siting/routing





Fr

•



SHPA: a GIS-based Small Hydropower Atlas





e web



provides a user friendly support tool for energy investors who want to:

SHPA

- Estimate HP productivity on the basis of flow and jump and environmental flows
- Rank sites for development of SHP plants, considering limiting factors such as infrastructures presence
 Screen for costs and optimal sizing of the plant

Do you want to invest and make profit in a small hydropower plants? **SHPA** will assist you in selecting the site that suits your needs and perform a fast and reliable technical and economical assessment.

Please visit our web site and became fast an hydropower manager: http://s4.85.129.171/hydropoweratlas/view/ola/ contacts: home@gecosistema.it





'SWITCH-ON has received funding from the European Union's Seventh Programme for research, technological development and demonstration under grant agreement No. 5035

Why LAND-RISK?

identification

- Statistical and geostatistical analysis tools
- Methodology for environmental and human health risk assessment

te

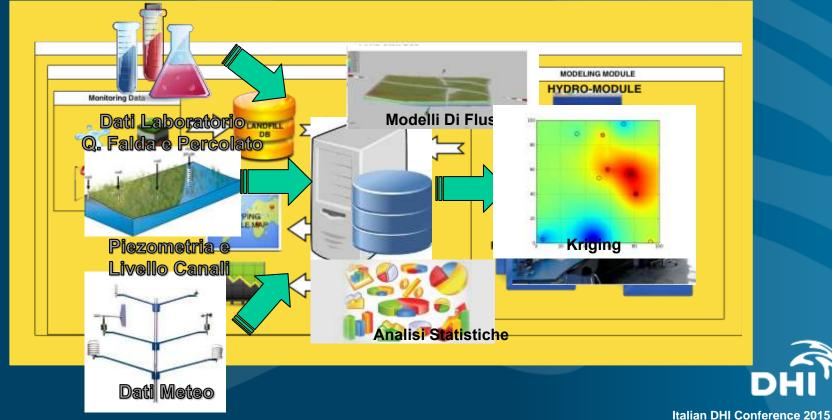
analysis

LAND-RISK

- LAND-RISK is a web-based Spatial Decision Support System able to manage, analyse, modelling and evaluate in real time (daily) the groundwater quality and risk for human and environment related to a Waste Landfill site.
- LAND-RISK is developed as a web services merging together the following elements:
 - real-time acquisition of data from monitoring sensors for water quality and aquifer hydraulic head
 - numerical hydrogeological model for flow and transport (FEFLOW)
 - hydrological water balance of the study area and for the landfill (HELP)
 - human health and groundwater risk/exposure assessment models
 - routines for spatial interpolation (Ordinary Kriging)
 - Open Source Web-GIS/mapping technology
 - Wizard reporting tool



LAND-RISK: Framework



Torino, 14-15 Ottobre 2015

LAND-R

 The DSS obtain re monitorii provide possibly the limits

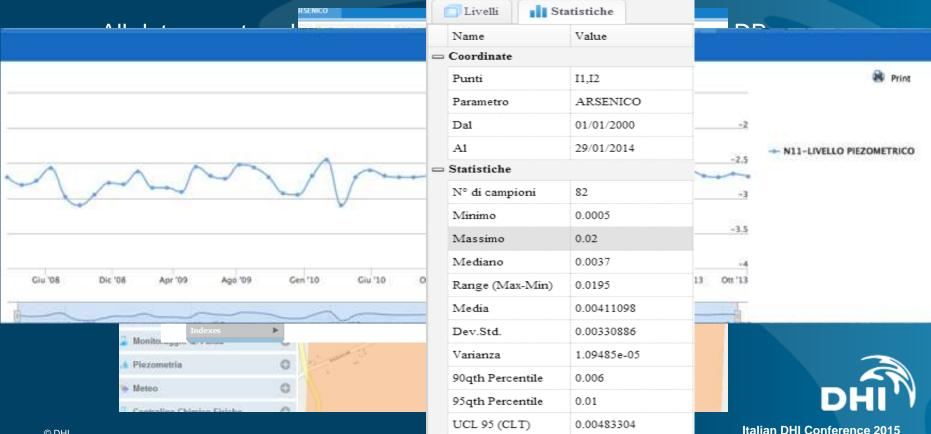
P

 The DSS Layer) a to install provide (real time I Authorities to lity at the tre able to on the site and violations of

vare (Open hout the need chnology can to the user in



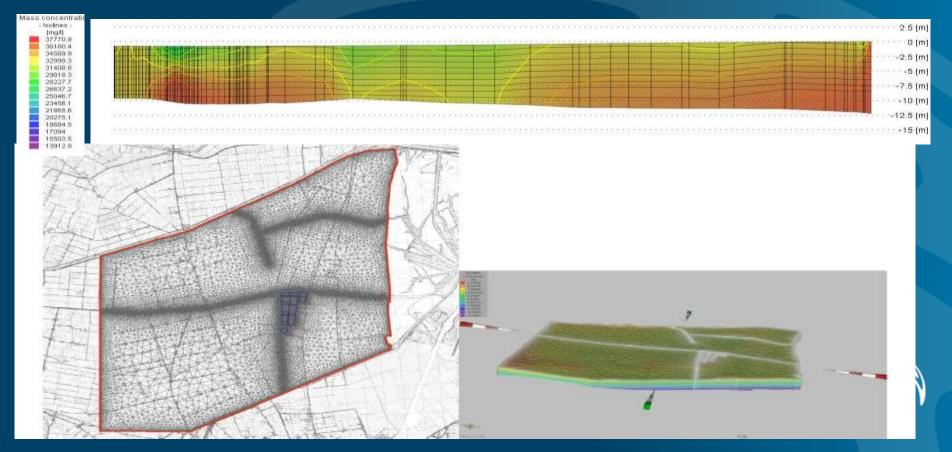
LAND-RISK: SPATIAL DB and GEO/STAT MODULE



LAND-RISK: HYDRO MODULE

- Daily Hydrological water balance of landfill (HELP) and for the recharge assessment (Pistocchi et al. 2008)
- Density dependent numerical 3D model (FEFLOW):
 - Daily RUN of flow conditions
- Back Analysis routine for source identification in case of potential contamination based on historical source leachate and flow conditions.





• Fase 1

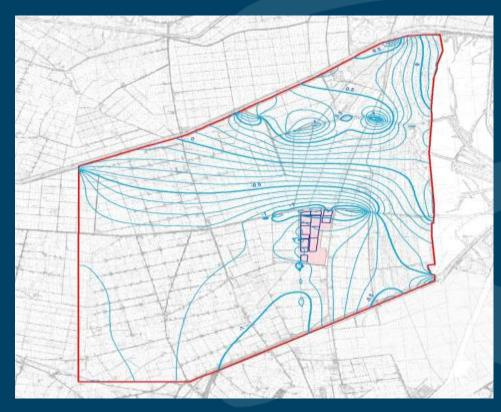
 modello stazionario 2D in grado di rappresentare le condizioni medie stagionali del flusso e piezometria presenti nell'area di studio

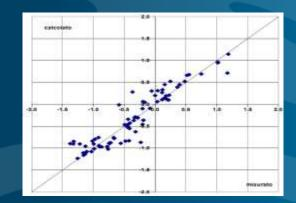
• Fase 2

 modello dinamico 3D delle condizioni di flusso in condizioni *density-dependent* (salinità variabile). Il modello 3D dinamico, in grado di rappresentare le condizioni di flusso dell'area di studio al variare delle condizioni al contorno (livelli sui canali) e della ricarica superficiale, costituirà il cuore del DSS e fornirà informazioni utili per l'analisi di eventuali superamenti dei limiti di concentrazione e l'individuazione delle potenziali sorgenti





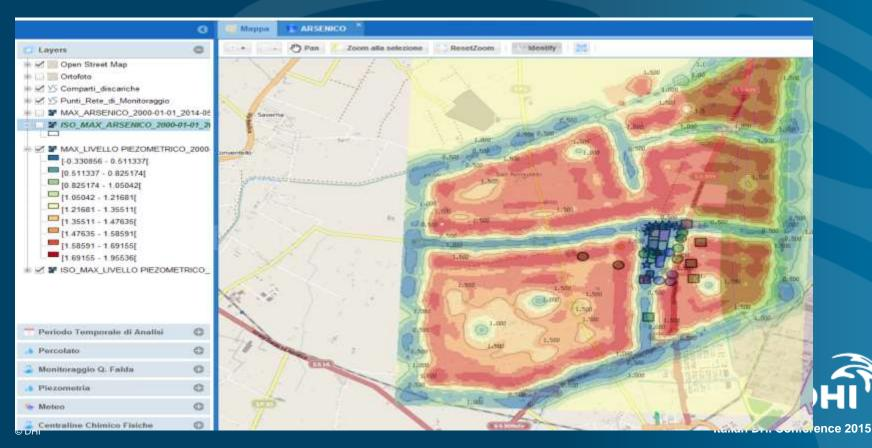




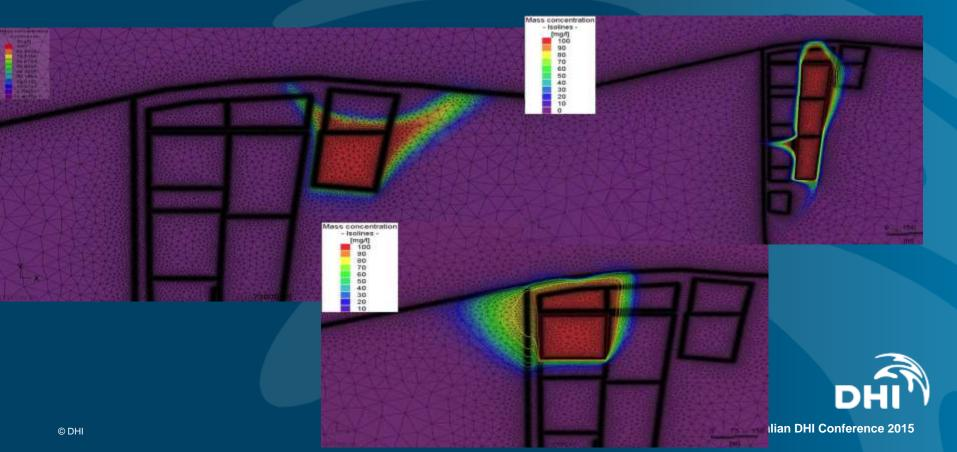
parametri statistici di scostamento



DHÎ

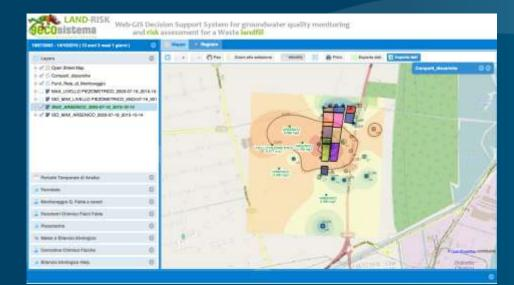


LAND-RISK: 3D numerical Transport model -Feflow



LAND-RISK ON-LINE

- LAND-RISK is actually operating in an important landfill site located in the North of Italy
- SICURA first implementation of LAND-RISK for HERA Spa





Geographic Environmental COnsulting

GIS Modellistica ambientale Studi ambientali Idnologia ed idnaulica

- Idrologia ed idraulica
- Energie rinnovabili



Grazie

Stefano Bagli

Contatti <u>stefano.bagli@gecosistema.it</u> www.gecosistema.in - www.gecosistema.com

Torino, 14-15 Ottobre 2015

